


Cambridge International Examinations Cambridge International Advanced Subsidiary and Advanced Level

### GEOGRAPHY

Paper 1 Core Geography INSERT 9696/12 May/June 2014

3 hours



### READ THESE INSTRUCTIONS FIRST

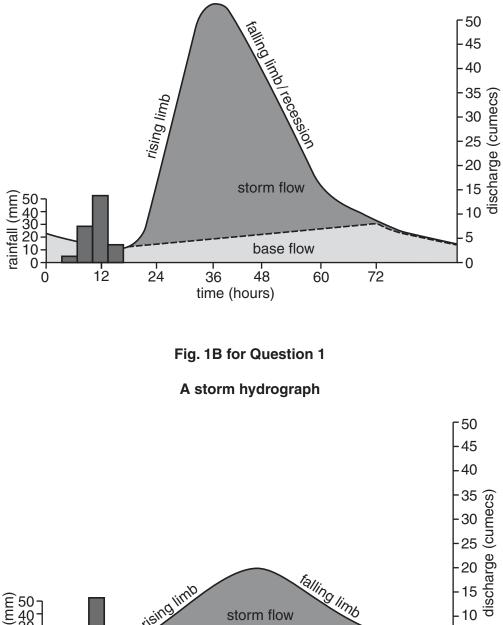
This Insert contains all the Figures referred to in the questions.

This document consists of 7 printed pages and 1 blank page.



Fig. 1A for Question 1

## A storm hydrograph



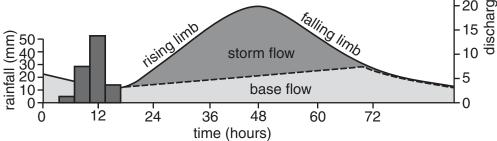
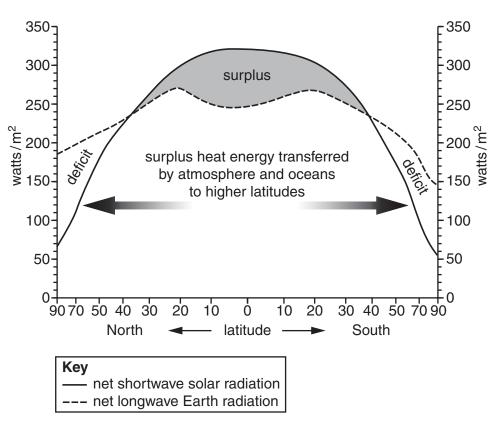
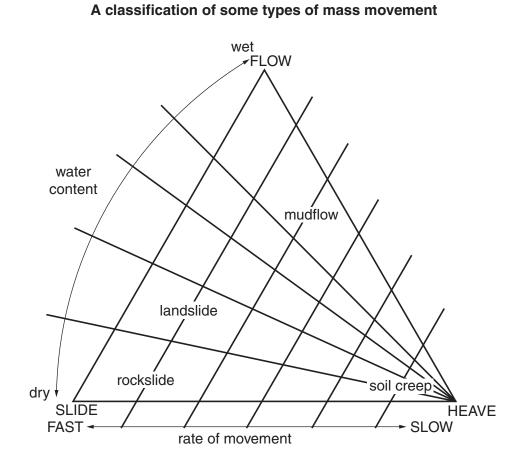


Fig. 2 for Question 2

3



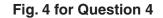




# Fig. 3 for Question 3

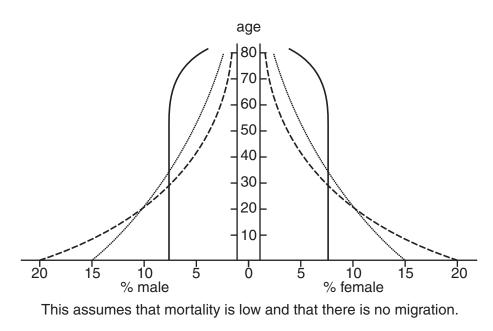
4

https://xtremepape.rs/



5

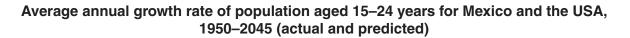




Key

low fertility
medium fertility
high fertility





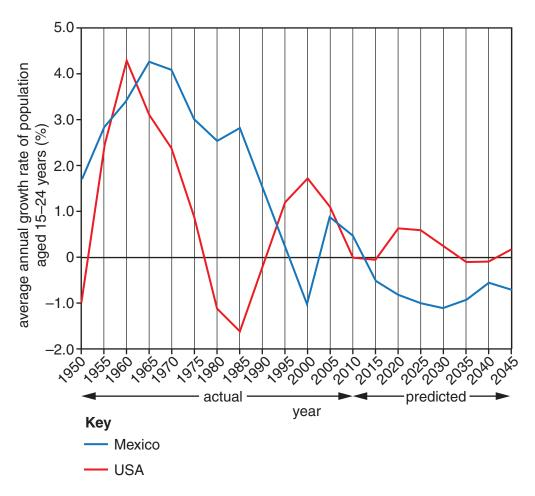


Fig. 6 for Question 6

7

Content removed due to copyright restrictions.

### **BLANK PAGE**

Copyright Acknowledgements:

Question 4 Fig. 4 © John R Weeks; Population: An Introduction to Concepts and Issues; Wadsworth Publishing Company; 1996. Question 5 Fig. 5 © Gregory B Weeks & John R Weeks; Irresistable Forces; Latin American Migration to the United States and its Effects on the South; University of New Mexico Press; 2009.

Question 6 Fig.6 © Gideon S Golany Et Al; Japanese Urban Environment; Elsevier Science LTD; 1998.

Permission to reproduce items where third-party owned material protected by copyright is included has been sought and cleared where possible. Every reasonable effort has been made by the publisher (UCLES) to trace copyright holders, but if any items requiring clearance have unwittingly been included, the publisher will be pleased to make amends at the earliest possible opportunity.

Cambridge International Examinations is part of the Cambridge Assessment Group. Cambridge Assessment is the brand name of University of Cambridge Local Examinations Syndicate (UCLES), which is itself a department of the University of Cambridge.

© UCLES 2014

9696/12/INSERT/M/J/14